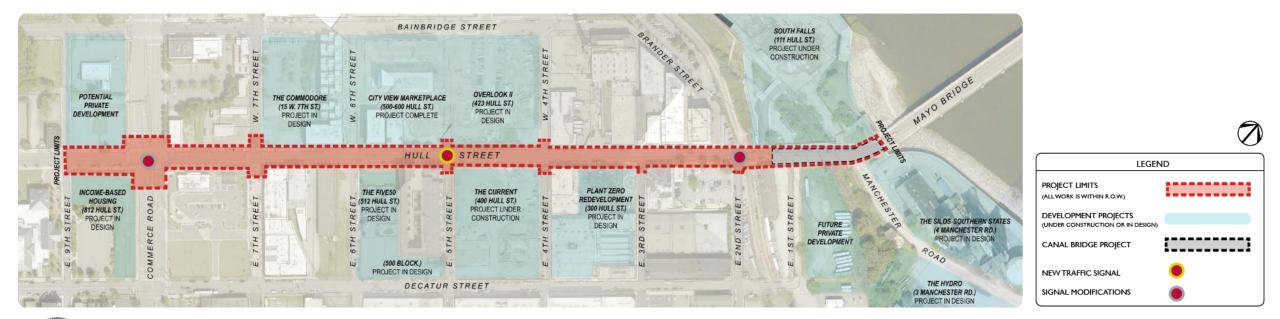
## Hull Street Streetscape

Spring 2022 Public Engagement UPC 111703 VDOT #U000-127-004, P101, C501



## **Project Location**

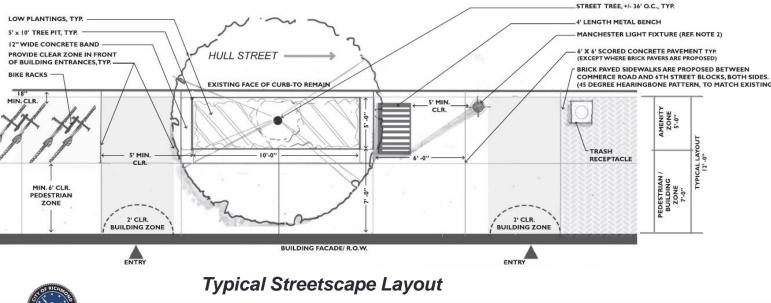
- The project proposes streetscape improvements in Manchester along Hull Street from 9<sup>th</sup> Street to the Flood Wall
  - All work will occur within City right-of-way, generally from back of curb to property lines
- This public information meeting is held to provide an opportunity for individuals or organizations to give comments on the proposed project.
  - The City of Richmond ensures compliance with Title VI of the Civil Rights Act of 1964.





## **Project Overview**

- Typical streetscape improvements include upgrades to sidewalk and new street trees and plantings, benches, bike racks, trash receptacles, and light fixtures
  - Improvements will enhance multimodal access and safety and provide for a consistent design along the Hull Street corridor



#### Looking south on Hull St at 7th St



### **Proposed Landscaping and Site Furnishings**





39 new street trees
 Nearly 300 new plantings
 17 new benches
 10 new bike racks
 14 new trash cans

### Summary of Improvements | 9TH STREET TO 7TH STREET



Reduce crosswalk length at Commerce Road and install new curb ramps

- Install new bus shelter near 7<sup>th</sup> Street
- Replace bus shelter between Commerce Rd and 9<sup>th</sup> St
- Add on-street parking on Commerce Road

5 Create planting area and space for future Fall Line Trail



#### Summary of Improvements | 7<sup>TH</sup> STREET TO 6<sup>TH</sup> STREET



1 Replace brick with concrete for consistent sidewalk material\*

#### Install new lighting fixtures\*

\* Project-wide improvement

Typical Lighting Fixture



#### Summary of Improvements | 5<sup>TH</sup> STREET TO 3<sup>RD</sup> STREET



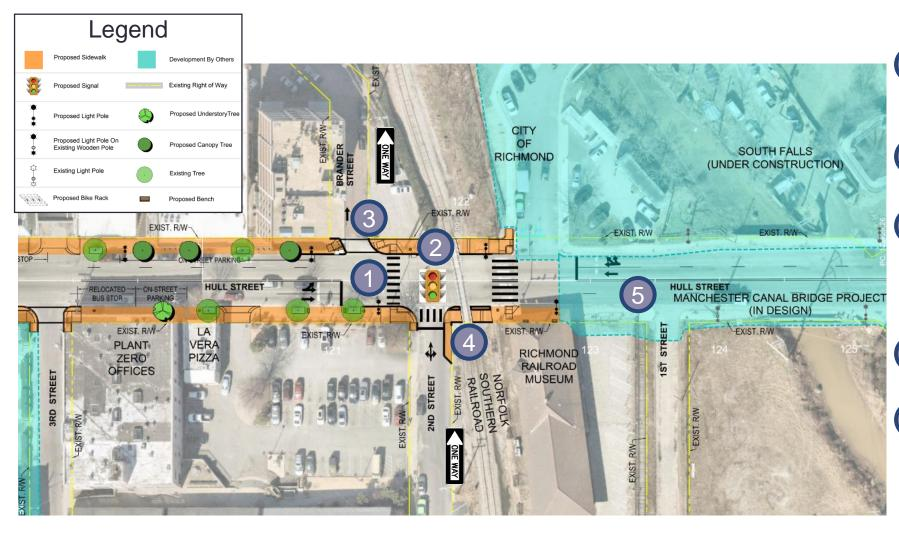
Install new traffic signal at 5<sup>th</sup> Street

Relocate bus stop downstream of 5<sup>th</sup> Street

③ Restrict on-street parking during AM/PM peak hours\*

\* Project-wide improvement

### Summary of Improvements | 3RD STREET TO FLOOD WALL



- Install additional crosswalk across Hull Street
- Modify traffic signal at 2<sup>nd</sup> Street
- Channelize Brander Street to improve pedestrian and motorist safety
- Add concrete sidewalk across railroad
- 5 Manchester Canal Bridge Improvements tie into Mayo Bridge project (UPC 113290)

## **Schedule and Cost**

#### Planned Project Schedule

Public Meeting Comments Close	May 12, 2022
Comment Responses Posted	May 27, 2022
<ul> <li>Advertise for Construction</li> </ul>	April 2025
Begin Construction	Fall 2025
End Construction	Fall 2026

Project Cost (Funded with SMART SCALE Grant)

Preliminary Engineering	=	\$781,000
Construction Phase	=	\$3,280,000
Right-of-Way Phase	=	\$0
Total Project	=	\$4,061,000

### Conclusion

#### Project Summary

- The Hull Street Streetscape improvements will include lighting and street furnishings, pedestrian safety treatments including crosswalks, and safety and operational intersection improvements
- No right of way takes are anticipated, from 9<sup>th</sup> Street to the Flood Wall.
- The improvements will enhance multimodal access and safety and provide for a consistent design along the Hull Street corridor
- Ninety percent design in Fall 2023.



# Thank you for participating in this Public Engagement process.

**★**Please take a short survey for feedback on this project:



Note: Comments outside of the project limits will not be addressed. Duplicated or similar comments will be combined and addressed once.

Written comments may be sent by mail or email to:

Winston D. Phillips, PMP – Project Manager 900 East Broad Street, Room 603 Richmond, VA 23219 (804)-646-5994

Winston.Phillips@RVA.gov

The public comment period will close on 05/12/2022. To be considered for review, comments *must* be received or post marked by 05/12/2022. Response will be posted on 05/27/2022.

