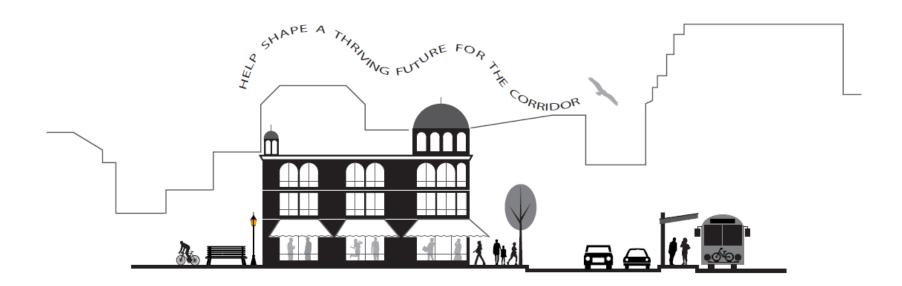
Broad & E. Main Street Corridor Plan

November 19, 2015



Focus of Corridor Plan

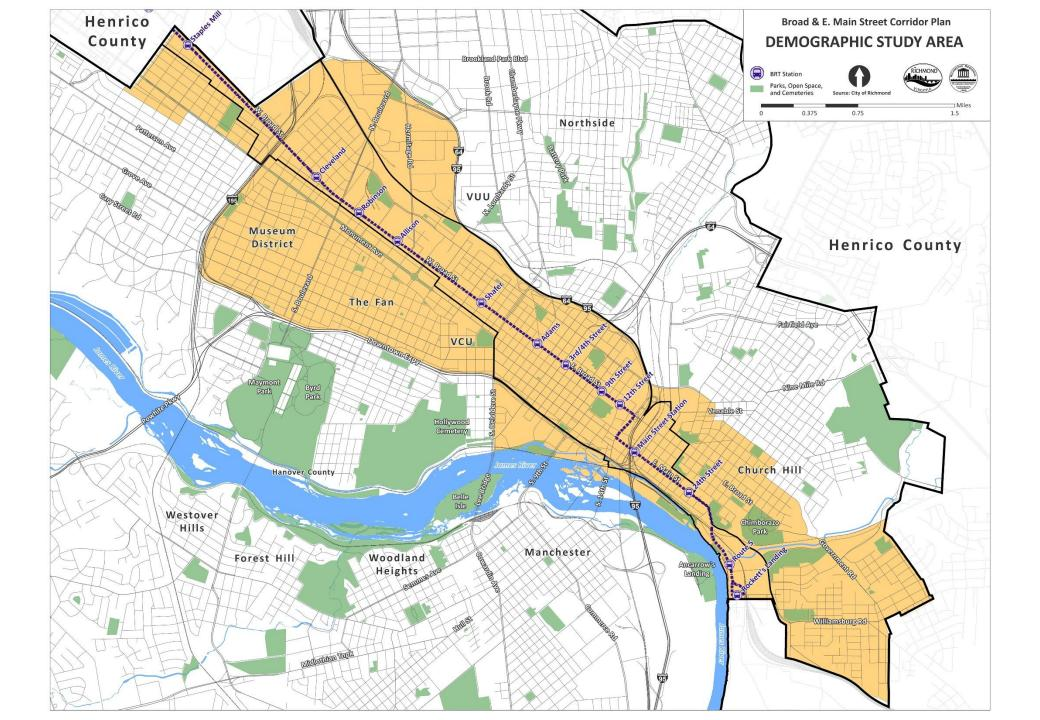
- Increased economic opportunity and connections among transportation, housing, and jobs to support \$1.1 billion in additional assessed value over 20 years
- 2. Sustainable, high-quality development with a mix of uses
- 3. Enhanced public realm and multi-modal connections



Why We're Here to Get Your Input:

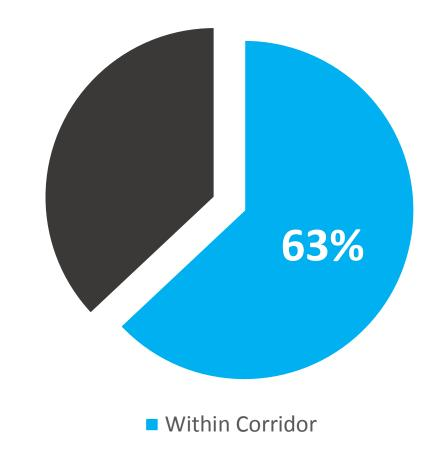
- 1. Where along the BRT corridor should development occur?
- 2. What should that development look like?
- 3. How should that development happen?





Employment

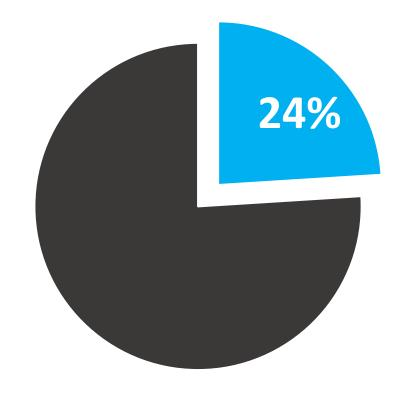
Over 92,000 jobs are within the areas adjacent to the Pulse BRT Route. This is almost 2/3 of all the jobs within the City of Richmond.



*Source: 2012 VEC Employment Data

Population

Nearly a quarter of the City's population-about 50,000 people-live in the neighborhoods around the Pulse BRT corridor.



Corridor Population

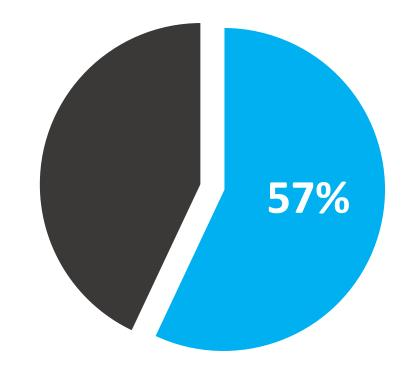
*Source: 2013 ACS 5-Year Estimates

Age

57% of the nearly 50,000 residents of the corridor are between the ages of 18 and 34.

Almost 15,000 of all corridor residents-or 30% - are between the ages of 22-29, making this by far the largest age group in the corridor.

The percentage of corridor residents that are 18-21 and 22-29 within the corridor is over twice their percentage of the City's overall population.

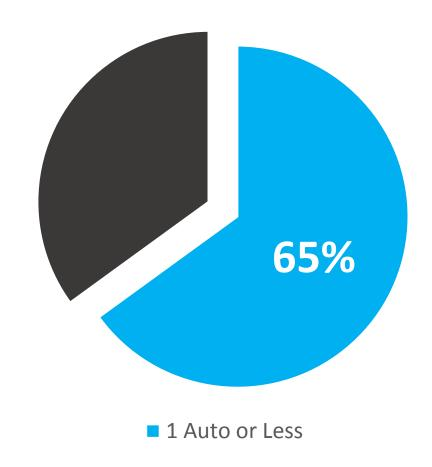


■ Millennial Corridor Residents, 18-34

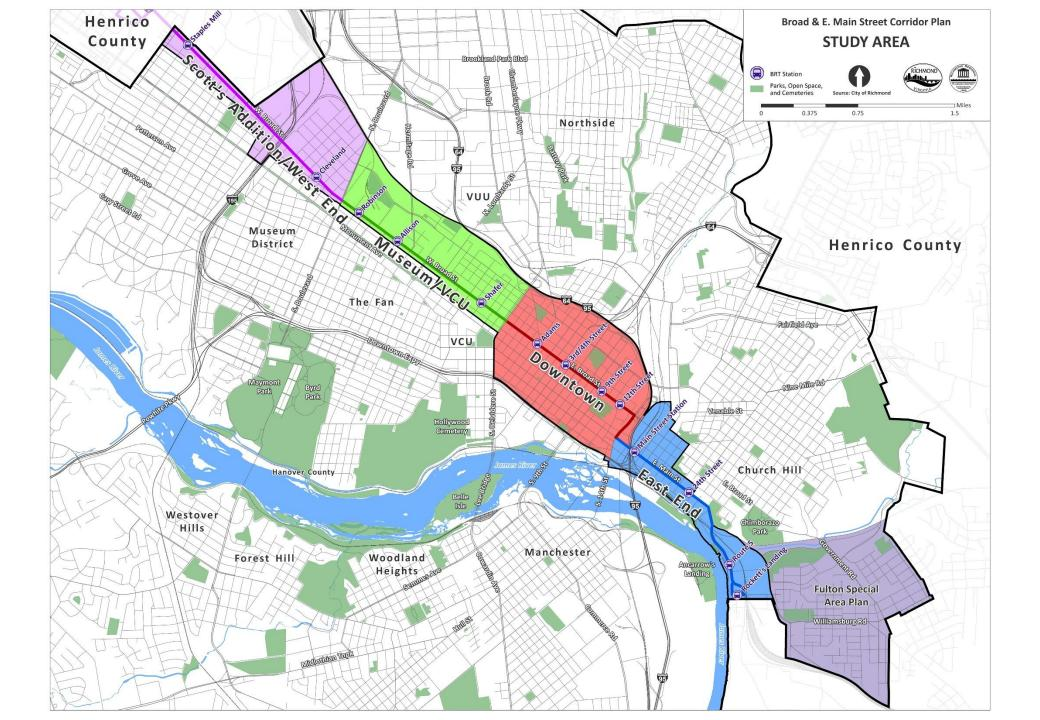
^{*}Source: 2013 ACS 5-Year Estimates

Automobile Ownership

The majority of corridor households are single-car households. 65% of Corridor households own 1 car or less.



*Source: 2013 ACS 5-Year Estimates



Development

Between 2000 and 2013, the number of households in nearby neighborhoods increased by 23%.

In the last five years, the plan area has seen over \$678 million dollars worth of building permit activity.

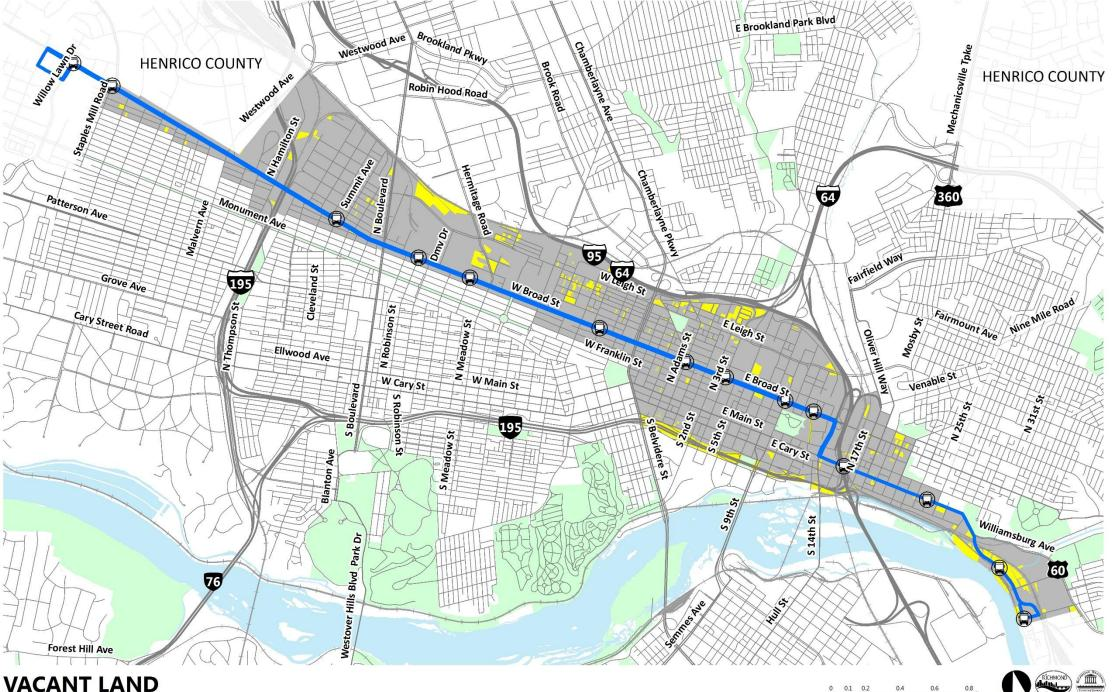
10% of land within the 1,866 acre plan area is currently vacant land, much of it ripe for redevelopment.







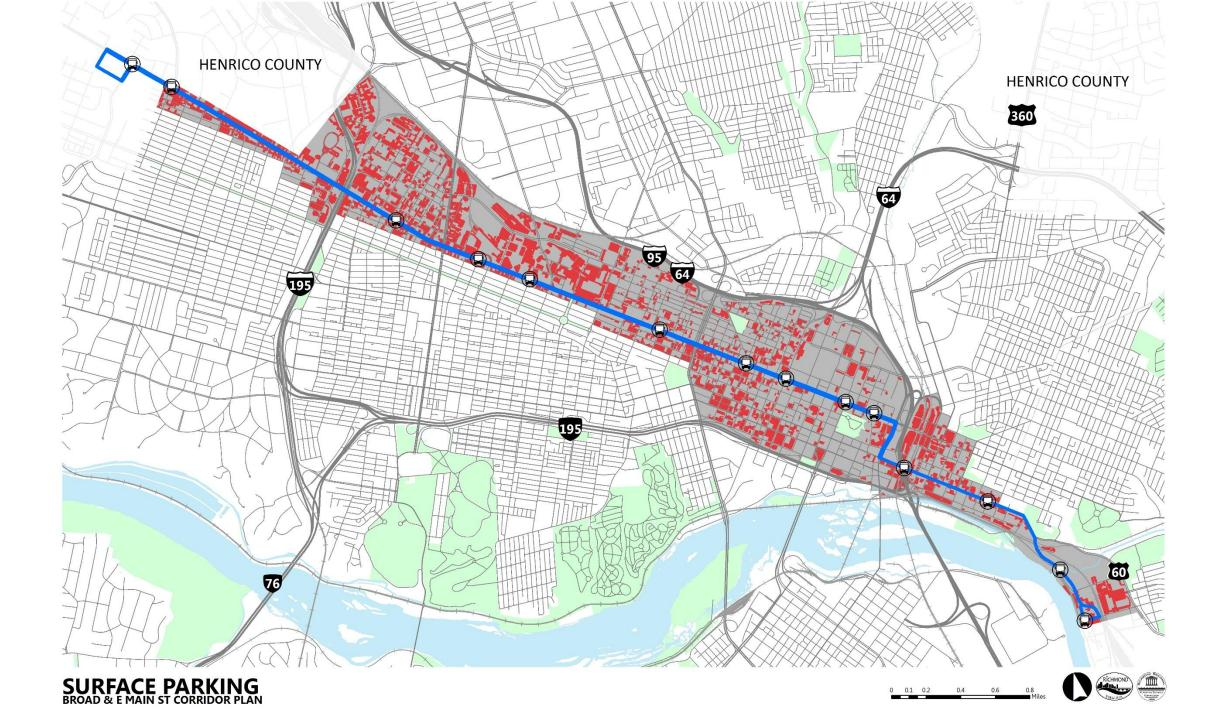
*Source: City of Richmond Assessor's Office and Building Permits, 2000 U.S. Census and 2013 ACS 5-Year Estimates

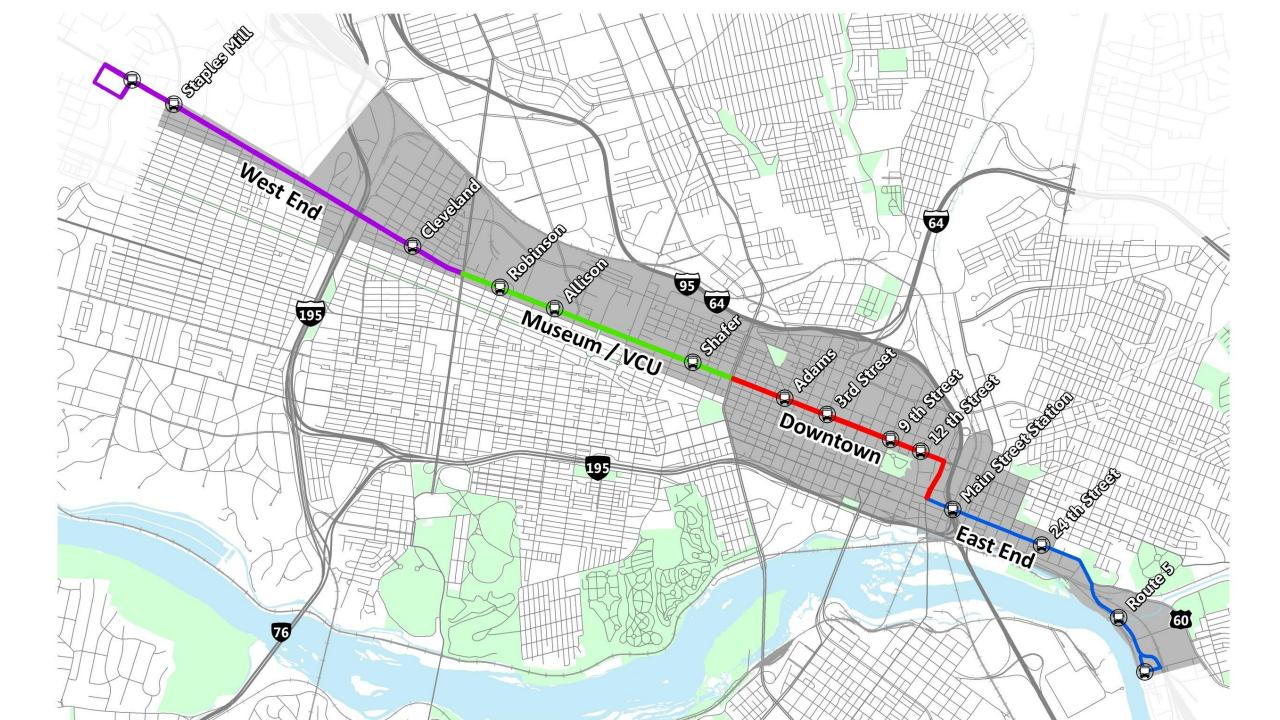












How do you envision the Corridor?

- Vision statement: In the future, this part of the city will be ______.
- Tables: Corridor segment discussion
- Development character images: vote with your stickers.

Do you have enough stickers for all this voting? Ready, go!

